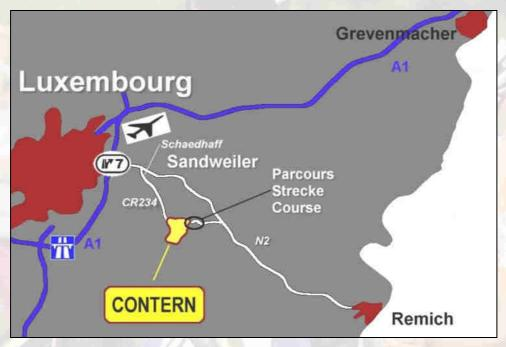
SOUVENIR MARCEL GILLES

ACCESS, PARKING, INFRASTRUCTURES:

➤ Contern is located 10 km at the East of Luxembourg-town and 5 km from the airport. To go there, you can take the exit 7 "Sandweiler - Remich" on the motorway A1 Luxembourg - Trier, then take the National road 2 direction Sandweiler until the roundabout "Scheedhaff". There, you can take the CR234 to Contern.



- > Start and Finish are in the rue de Moutfort in Contern, at the exit of the village in direction of Moutfort.
- The **permanent office** is in a bus situated in the rue de Moutfort, next to the entrance to the course coming from Contern. It is open between 11h00 and 16h30 o'clock.
- > Showers and Changing rooms as well as possible anti-doping controls are in the Sports Centre « Um Ewent », situated 41, rue de Syren in L-5316 Contern.
- Parking places for the riders are in the rue de Moutfort in Contern, between the crossing with the rue von der Feltz and the beginning of the course, as well as in front of the old primary school rue de Moutfort and next to the old Sports Centrum, rue des Sports in Contern.
- Parkings places for spectators are next to the Sports centre « Um Ewent » rue de Syren, coming from the directions Moutfort (via deviation) and Syren as well as in the Industrial Zone in Contern, rue Weiergewann and rue Edmond Reuter, coming from Sandweiler or Alzingen. From these two points, the course can be reached by foot in about one kilometer. Inside the village of Contern, only few parking spots are available, and the traffic signs must be strictly followed.
- The CR234 between Contern and Moutfort is closed for all road traffic between 10h00 and 17h00 o'clock









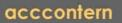




manufaktur

en collaboration avec le supporterclub AB Contern



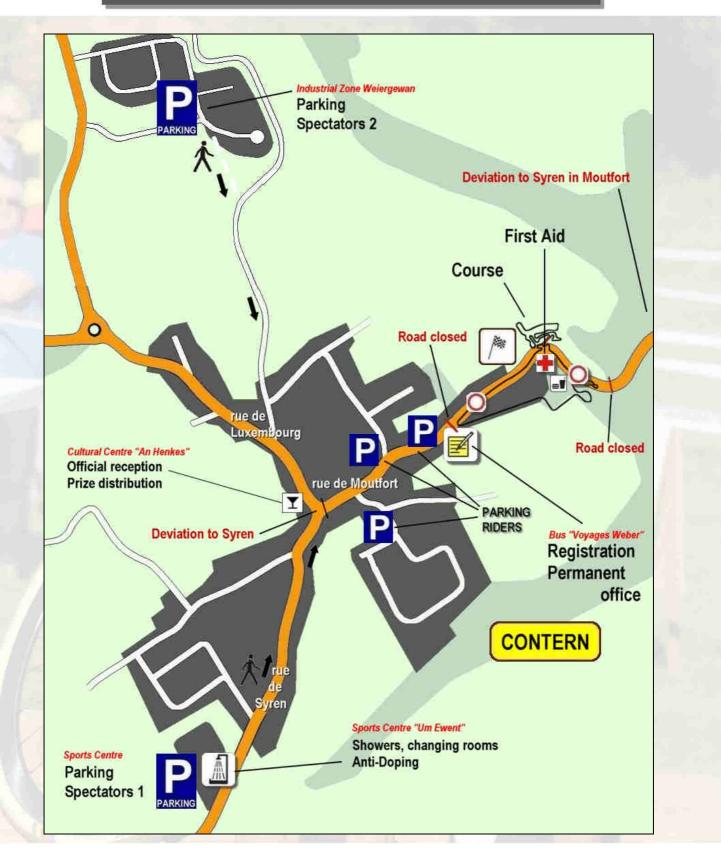




CYCLO-CROSS INTERNATIONAL

CONTERN

SOUVENIR MARCEL GILLES















avec le support de l'Administration Communale de Contern

ACCContern

